# Optional Draft Prospectus Checklist for Conservation and Mitigation Banks in California [Revised May 2021]

Please refer to the "Interagency Guidance for Preparing Mitigation Bank Proposals in California", revised May 2021, for procedures related to the submission of a conservation and mitigation bank proposal.

We recommend that you review the policies and guidance from all the agencies with jurisdiction for the credits you are seeking. Some of the websites where you can find these policies are included below.

- U.S. Army Corps of Engineers (USACE) http://www.spd.usace.army.mil/Missions/Regulatory/Public-Notices-and-References/
- U.S. Environmental Protection Agency (USEPA) -- <a href="https://www.epa.gov/cwa-404/federal-guidance-establishment-use-and-operation-mitigation-banks">https://www.epa.gov/cwa-404/federal-guidance-establishment-use-and-operation-mitigation-banks</a>
- U.S. Fish and Wildlife Service (USFWS) https://www.fws.gov/endangered/landowners/conservation-banking.html
- National Marine Fisheries Service (NMFS) -http://www.westcoast.fisheries.noaa.gov/habitat/conservation/index.html
- California Department of Fish and Wildlife (CDFW) -https://www.wildlife.ca.gov/Conservation/Planning/Banking
- State Water Resources Control Board -- <a href="https://www.waterboards.ca.gov/">https://www.waterboards.ca.gov/</a>

Following Interagency Review Team (IRT) review of the Draft Prospectus, additional information may be requested for evaluating the proposal. Acceptance of a Draft Prospectus does not guarantee final approval of a Bank; only that the review can proceed to the Prospectus.

This preliminary review is optional but strongly recommended. It is intended to identify potential issues early so the Bank Sponsor may attempt to address those issues prior to the start of the formal review process.

The following information is needed to evaluate the Draft Prospectus. A greater level of detail provided in the Draft Prospectus will result in a more comprehensive assessment of the site's suitability. When including attachments to the Draft Prospectus, please use descriptively labeled file names to facilitate IRT review.

Electronic copies of the documents described in this checklist must be uploaded to the proposed Bank's Cyber Repository in Regulatory In-lieu fee and Bank Information Tracking System (RIBITS), <a href="https://ribits.ops.usace.army.mil">https://ribits.ops.usace.army.mil</a>. For submittal of draft prospectus documents, please contact the agencies reviewing the bank proposal for instructions how to appropriately submit a draft prospectus package.

In order to establish the Bank in RIBITS, the Bank Sponsor or their designee must contact the appropriate point of contact with the USACE, USFWS, or NMFS and provide the following information:

Page 1 May 05, 2021

- Bank name,
- USACE identification number (if known),
- type of Bank (private commercial, combination public/private, single client), latitude and longitude (in decimal degrees), and
- a map of the proposed Bank Property.

## **CHECKLIST**

po wa wil na	oposed Bank Name – Use a unique short name based on a geographic feature it ssible and include "Mitigation Bank" in the name for Banks proposing to sell iters of the U.S. credits or include "Conservation Bank" in the name for Banks that I not be selling waters of the U.S. credits. Please note, the IRT may request the me of the proposed Bank be changed if the name has been used for another ink.
Sp	nk Contacts – include the name, address, phone, fax, and email for: Bank consor, Property Owner, and, if known, consultants, proposed Endowment Holder, posed Conservation Easement Grantee, etc.
Ва	nk Purpose
	Describe how the property would provide suitable habitat (e.g. the factors considered during the site selection process, including watershed scale features such as aquatic habitat diversity, habitat connectivity, relationships to hydrologic sources, land use trends, ecological benefits, occupied with listed species and compatibility with adjacent land uses).
Lo	cation Maps and Aerial Photos
	General vicinity map (identifying major cities, roads, county boundaries, or other commonly recognizable landmarks);
	Address; if no street address is available, include a written description of the location and driving instructions to the proposed Bank Property;
	Site coordinates (latitude/longitude in decimal degrees), Assessor Parcel Number(s) (APN), access points, and size (in acres) of the proposed Bank Property;
	7.5-minute U.S. Geologic Survey (USGS) map showing boundaries of the proposed Bank Property and include the name of the quadrangle;
	A separate map depicting other conserved lands in the vicinity of the proposed Bank Property. The map should include the level of conservation (i.e., private land versus state land, owned in fee-title, conservation easement for agriculture, etc.);

Page 2 May 05, 2021

	Ц	Property and surrounding properties.
□ Cre		editing
		Provide a description of the habitat and/or species proposed for crediting and the relationship to regulatory programs and authorities, as applicable. For example, to compensate for unavoidable impacts to aquatic resources and federal-or state- listed species and their habitat authorized under the Clean Water Act, federal Endangered Species Act and California Endangered Species Act.
		Include a description of the type of Bank (e.g., combination public/private, private commercial, private non-profit, private commercial, or single client).
	loca US	rvice Area – If known, provide a map showing the proposed Bank Property ation and its position within the limits of the proposed Service Area(s) (e.g., a GS 8-digit hydrologic unit code (HUC), county boundaries, listed species overy units, etc.).
	Bas	seline Site Conditions – Briefly describe current site conditions, including:  Acreage of the proposed Bank Property;
		Description and approximate acreage of existing habitat types on the proposed Bank Property (i.e. vernal pools, uplands);
		Species known or potentially present (include survey methodology utilized, if conducted);
		Site history, including past and present land uses (e.g., grazing practices), location in the floodplain, surrounding land uses and zoning;
		Current ground-level photos of the Bank Property.
	land des con or f	gional Context – If available, briefly discuss compatibility of existing/proposed duses with adjacent property(ies), including known present and proposed zoning signations, discuss potential conflicts with any conservation plans, CDFW aceptual area plans, Williamson Act Contracts, or other land use plans, policies, ederal/state/local regulations. Several resources are available including b://www.wildlife.ca.gov/Data/BIOS.
	Conceptual Plan – Please briefly describe how the proposed Bank Property will establish, re-establish, restore, and/or preserve aquatic resources, habitat for	

Page 3 May 05, 2021

	special-status species, and other habitat or resources. <sup>1</sup>		
proposed Bank Property that may affect the conservation values of the propo- Bank (e.g., severed mineral rights, utility easements, etc.). Provide information		garding ownership of any rights that have been severed from title (e.g., mineral	
		nds not appropriate for Banking <sup>2</sup> - Identify if the proposed Bank Property has en or is being used as:	
		CDFW owned or conserved lands;	
		Land used as mitigation for a previous project(s);	
		Land already designated or dedicated for park or open space use, where that use is generally compatible with sustaining biological values;	
		Land purchased for designated purposes which are not consistent with habitat preservation, where the use of the land is irrevocably limited to the incompatible activity (e.g., lands purchased for roads, landfills, etc.);	
		Land acquired by a public entity (e.g., with State Bond Act funds) or provided to a jurisdiction for park or natural open space purposes. These criteria excludes land purchased by state and local agencies specifically for the purposes of mitigation or mitigation banking assuming the funding source is appropriate;	
		Lands with existing easements that are incompatible with the purposes of the Bank; or	
		Details regarding public funding received for restoration, acquisition or other purposes on all or a portion of the proposed Bank Property (e.g., funding source, amount received, purpose, number of acres affected by each purpose, etc.).	

Page 4 May 05, 2021

<sup>&</sup>lt;sup>1</sup> See South Pacific Division, Regional Mitigation Monitoring Guidelines, Section 4.4: http://www.spd.usace.army.mil/Portals/13/docs/regulatory/mitigation/MitMon.pdf

<sup>&</sup>lt;sup>2</sup> See <a href="https://www.wildlife.ca.gov/Conservation/Planning/Banking/Appropriate-Lands">https://www.wildlife.ca.gov/Conservation/Planning/Banking/Appropriate-Lands</a>

## Prospectus Checklist for Conservation and Mitigation Banks in California [Revised May 2021]

Please refer to the "Interagency Guidance for Preparing Mitigation Bank Proposals in California", revised May 2021, for procedures related to the submission of a conservation and mitigation bank proposal.<sup>3</sup>

We recommend that you review the policies and guidance from all the agencies with jurisdiction for the credits you are seeking. Some of the websites where you can find these policies are included below.

- U.S. Army Corps of Engineers (USACE) http://www.spd.usace.army.mil/Missions/Regulatory/Public-Notices-and-References/
- U.S. Environmental Protection Agency (USEPA) -- <a href="https://www.epa.gov/cwa-404/federal-guidance-establishment-use-and-operation-mitigation-banks">https://www.epa.gov/cwa-404/federal-guidance-establishment-use-and-operation-mitigation-banks</a>
- U.S. Fish and Wildlife Service (USFWS) https://www.fws.gov/sacramento/es/Conservation-Banking/Home/es conse-banking.htm
- National Marine Fisheries Service (NMFS) -http://www.westcoast.fisheries.noaa.gov/habitat/conservation/index.html
- California Department of Fish and Wildlife (CDFW) -https://www.wildlife.ca.gov/Conservation/Planning/Banking
- State Water Resources Control Board -- https://www.waterboards.ca.gov/

Following Interagency Review Team (IRT) review of the Prospectus, additional information may be requested for evaluating the proposal. Acceptance of a Prospectus does not guarantee final approval of a Bank only that the review can proceed to the Bank Enabling Instrument stage.

For submittal of prospectus documents, please contact the agencies reviewing the bank proposal for instructions how to appropriately submit a prospectus package.

If revised documents are submitted, you must provide a clean copy, a redline/track changes copy, and a summary of major changes with justification for such changes, along with the current revision date. In addition, the document must be upload to the proposed Bank's Cyber Repository in RIBITS, <a href="https://ribits.ops.usace.army.mil">https://ribits.ops.usace.army.mil</a>.

In order to establish the proposed Bank in RIBITS, the Bank Sponsor or their designee must contact the appropriate point of contact with the USACE, USFWS, or NMFS and provide the following information:

Bank name,

Page 1 May 05, 2021

\_

<sup>&</sup>lt;sup>3</sup> Additional information may be requested to deem the prospectus complete.

- USACE identification number (if known),
- type of Bank (private commercial, combination public/private, single client), latitude and longitude (in decimal degrees), and
- a map of the proposed Bank Property.

## **CHECKLIST**

□ Proposed Bank Name – Use a unique, short name based on a geographic feature if possible and include "Mitigation Bank" in the name for banks proposing to sell waters of the U.S. credits or include "Conservation Bank" in the name for banks that will not be selling waters of the U.S. credits. Please note, the IRT may request the name of the Bank be changed if the name has been used for another bank.				
□ <b>Bank Contacts</b> – Include the name, address, phone, fax, and email for: Bank Sponsor, Property Owner, and, if known, consultants, proposed Endowment Holder, proposed Conservation Easement Grantee, etc.				
☐ <b>Qualifications of the Bank Sponsor</b> – Describe qualification of Bank Sponsor to successfully complete the type(s) of mitigation project(s) proposed, including information describing any similar previous activities by the Bank Sponsor.				
<ul> <li>Statement of training or on-the-job experience of team (i.e., Bank Sponsor, consultant, engineer, etc.) to design and implement Bank.</li> </ul>				
<ul> <li>Describe successful and unsuccessful experiences of the Bank Sponsor in similar previous activities.</li> </ul>				
<ul> <li>Names and mailing addresses of adjacent Property Owners (for public notice mailing).</li> </ul>				
□ Business Entity Verification and Authorizations –Entities that wish to conduct business in California must be validly formed, registered to do business, and in good standing with the California Secretary of State's Office. The IRT will review all business entities for verification of legal authority to conduct business in California and to sign all banking documents. Please see a list of minimum required documents and provide copies of documents listed by your business type:				
Corporation (non-profit and for-profit):				
☐ Certificate of Active Registration with the Secretary of State;				
☐ Certificate of Good Standing;				
☐ Articles of Incorporation, and all amendments;				
☐ Bylaws, and all amendments; and,				

Page 2 May 05, 2021

Corporate Resolution approving the transaction and authorizing the signing of all documentation.
Filed Certificate of Active Registration with the Secretary of State Certificate of Good Standing Articles of Organization (Form LLC-1), and all amendments Operating Agreement, and all amendments Member/Manager Written Consent approving the transaction and authorizing the signing of all documentation
Filed Certificate of Active Registration with the Secretary of State Certificate of Good Standing Certificate of Limited Partnership (Form LP-1 or LP-5), and all amendments (Form LP-2 or LP-6) Limited Partnership Agreement, and all amendments Partnership Resolution approving the transaction and authorizing the signing of all documentation
Statement of Partnership authority pursuant to Section 16303 of the California Corporation Code (Form GP-1), executed by at least two partners, and a copy of any amendments to such statement (Form GP-7).  Partnership Resolution approving the transaction and authorizing the signing of all documentation
Describe purpose of Bank and its relationship to regulatory programs and authorities, as applicable (e.g., to provide compensatory wetland mitigation for unavoidable impacts to aquatic resources or federal- or state-listed species and/or habitat). In addition, include a description of the type of Bank (e.g., combination public/private, private commercial, private non-profit, private commercial, or single client).  Describe the general need for the proposed Bank.
Description of the factors considered during the site selection process, including

Page 3 May 05, 2021

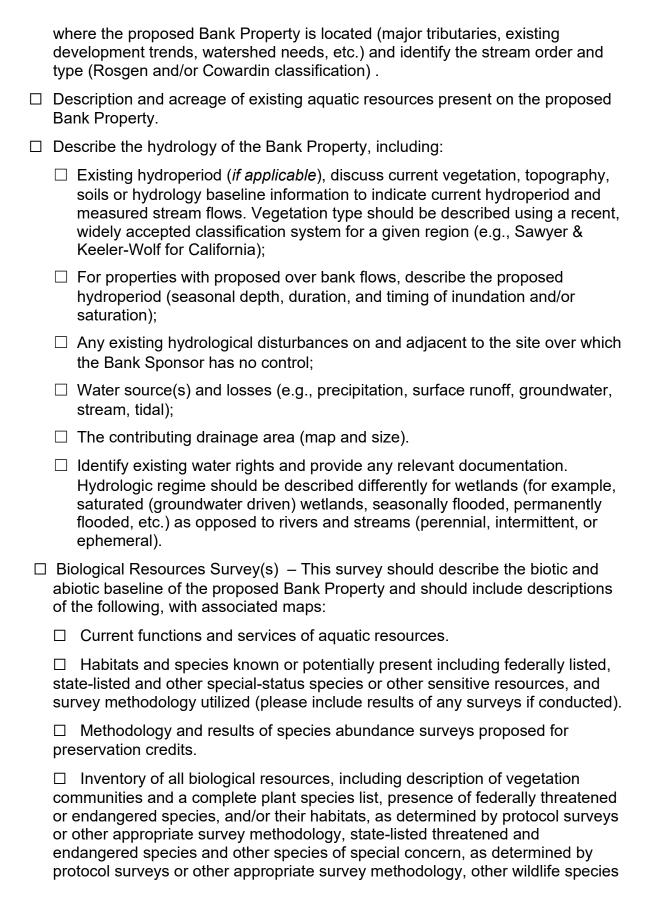
watershed scale features such as aquatic habitat diversity, habitat connectivity, relationships to hydrologic sources, land use trends, contribution to conservation of species, ecological benefits, and compatibility with adjacent land uses. Reference applicable agency guidance or regulatory requirements as appropriate.

<b>Location Maps and Aerial Photos –</b> All maps (unless historic) should include the accurate boundary of the proposed Bank Property, north arrow, and adjacent roadways. Aerial photographs must be orthorectified, date-stamped, and with the imagery source identified on the map. Date of imagery must be chosen such that aquatic resources have maximum visibility (e.g., during wet season).		
	deg Ban des	nk location map, with address, site coordinates (latitude/longitude in decimal rees), APN(s), and size (in acres) of the proposed Bank property and overall lik site (if different). If no street address is available, then include a written cription of the location, access points, and driving instructions to the Bank perty.
		neral vicinity map (identifying major cities, roads, county boundaries, or other monly recognizable landmarks).
		or aerial photographs that reflect current conditions of the Bank Property and rounding properties, at least one of which shows existing site topography.
☐ A separate map depicting other conserved land in the vicinity of the Bank Property. The map should include the level of conservation (i.e., private land versus state land, owned in fee-title, conservation easement for agriculture, etc.).		
	Dat	pecies credits are proposed, a map showing the California Natural Diversity abase (CNDDB) records within a 5-mile or species-specific radius of the Bank perty or other appropriate dataset of species distribution or occurrence.
	Also	depicting existing zoning of the Bank Property and surrounding properties. Include county or city land use and zoning and any proposed changes, as as floodplain boundaries and designations (e.g. FEMA 100-year floodplain).
	Bou	indaries of Bank Property overlain on all of the following:
		National Wetland Inventory and or State Wetland maps
		NRCS soil surveys,
		HUC map (depicting 10- and 8-digit HUC boundaries with associated dentifiers),
		7.5-minute USGS topographic map (include the name of the quadrangle).
ty	pe o	Evaluation and Credit Release Schedule – The proposed number and f credits (in acres/linear feet) on the Bank Property and the proposed credit e schedule if proposed deviation from the Bank Enabling Instrument

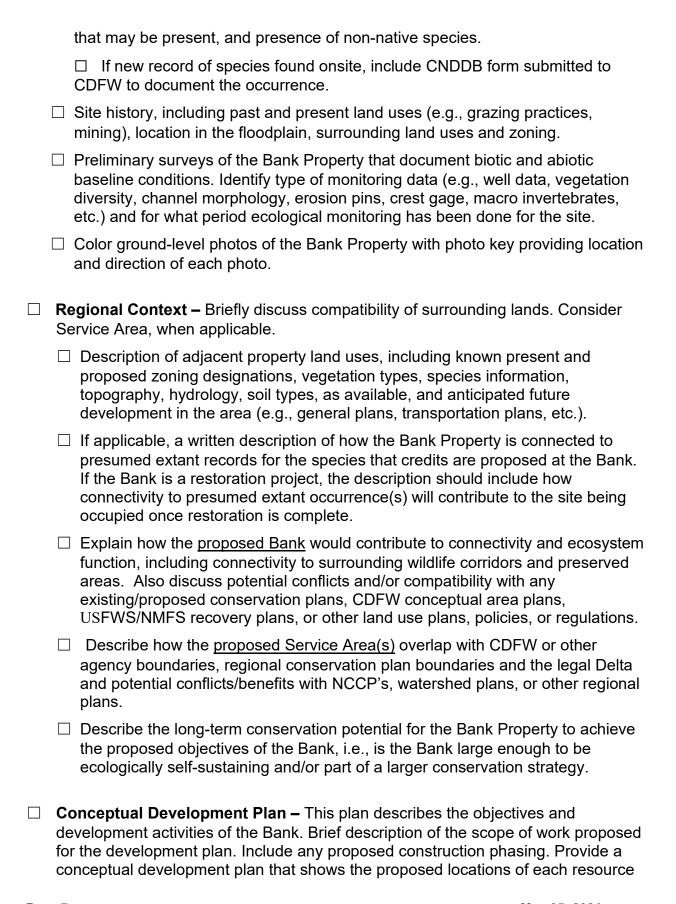
Page 4 May 05, 2021

ΙE	emplate, should include the following:
	Description of the resource type(s) (e.g., forested/emergent/scrub-shrub wetland, perennial stream, open water, upland/riparian, species habitat, etc.) that are proposed for crediting.
	Description of the approximate amount(s) (acres, linear feet) of each type of resource and the proposed methods of compensation, as defined at 33 C.F.R. § 332.2 (i.e., re-establishment, rehabilitation, establishment, enhancement, and/or preservation) intended to achieve the proposed objectives of the Bank.
Se	rvice Area
	Provide a map showing the Bank Property location and its position within the limits of the proposed Service Area(s) (e.g., a USGS 8-digit HUC, county boundaries, listed species recovery units, etc.).
	The Service Area map should have sufficient detail to be able to determine the boundaries, including counties, landmarks, roads, etc. on all sides of the proposed Service Area.
	Location of the Bank Property with the 8-, 10-, and 12-digit HUCs depicted (as appropriate) along with aquatic resource type, eco-region and any existing Service Area(s) for the same resource types that overlap the proposed Service Area.
	Provide a rationale of the general need for the credits in the proposed Service Area(s), and the basis for such a determination:
	For Mitigation Banks, provide a watershed-based rationale for determining the limits of the proposed Service Area consistent with current agency guidance.
	For Conservation Banks, provide an ecological rationale specific to the proposed species or habitat credits being sought for determining the limits of the proposed Service Area, including recovery units described in the USFWS and/or NMFS Recovery Plan specific to the proposed credit type, if available.
Baseline Site Conditions – Summarize baseline site conditions and the ecological suitability (chemical, physical, and biological) of the site to support the proposed types of mitigation to be implemented on the Bank Property. Factors for consideration include, but are not limited to, land use and zoning, vegetation, hydrology, soils, development trends (i.e., anticipated land use changes), habitat status or functions (e.g., re-establishment of habitat corridors or habitat for species of concern), and water quality and floodplain management goals. Site conditions description to include:	
	General site conditions.
	Geographic location and features such as a description of the overall watershed

Page 5 May 05, 2021



Page 6 May 05, 2021



Page 7 May 05, 2021

٠.	tigation.
	Describe the objectives of the proposed Bank
	Include preliminary maps detailing the anticipated location and acreages of aquatic resource, covered species or covered credits. If restoration is proposed these maps should include historic aerial photographs and/or historic topographic maps, as available.
	Technical feasibility of the proposed Bank. Describe the feasibility of the proposed mitigation techniques required to develop the Bank. Banks should be designed to be self-sustaining over time with minimal maintenance. <sup>4</sup>
	Assurance of sufficient water rights to support the long-term sustainability of the Bank.
	The Bank Sponsor must have sufficient control over hydrology inputs and outputs on the Bank site to ensure that hydrology is available. In addition, the Bank should not result in the interruption of downstream flows or the flooding of upstream properties.
	The plan should detail anticipated increases in functions and services of existing aquatic resources and their corresponding effect within the watershed (i.e., habitat diversity and connectivity, floodplain management, or other landscape scale functions). Describe the manner in which the resource functions of the Bank will address the functional needs of the watershed, eco-region, physiographic province, or other geographic area of interest.
	Describe ecological suitability of the Bank Property to achieve the objectives of the Bank (i.e., watershed/hydrology analysis, soils, topography, compatibility with adjacent land uses, watershed management plans), including physical, chemical, and biological characteristics of the Bank Property and how it will support the planned types of aquatic resources and functions, as applicable.
	Include proposed performance standards and monitoring methods for assessing how the objectives of the Bank will be met.
	Describe elements of the design that will create long-term management challenges, such as water control structures, culverts, dams, berms, or other challenges that would require intensive management.
	Address the long-term viability and sustainability of the Bank with regard to climatic changes, including drought and flood risk.
	Methods for establishing, restoring, rehabilitating, and/or preserving wetlands and other aquatic resources and habitat for special-status species and other

Page 8 May 05, 2021

<sup>&</sup>lt;sup>4</sup> See South Pacific Division, Regional Mitigation Monitoring Guidelines, Section 4.4: <a href="http://www.spd.usace.army.mil/Portals/13/docs/regulatory/mitigation/MitMon.pdf">http://www.spd.usace.army.mil/Portals/13/docs/regulatory/mitigation/MitMon.pdf</a>

	habitat or resources.
	Including methodology and criteria for determining credit availability and how species credits above the baseline would be awarded.
	Anticipated schedule for implementation and completion.
	The proposed general accounting and reporting procedures to be used.
	A comparison of the baseline condition with proposed condition after Bank Establishment.
	Describe any proposed construction phases, including descriptions of each construction phase, boundaries, target habitat/species, and the number of credits associated with each phase.
lim	<b>nk Operation –</b> Description of how the Bank will be operated, including but not ited to the proposed ownership arrangements and long-term protection and inding.
	Describe the future long-term ownership and use of the Bank Property once the Bank is established and Bank development activities are completed, if applicable, and the proposed Bank has met the performance standards.
	Identify the financial mechanisms for Bank establishment and the party responsible for conducting routine site inspections and management activities.
	Type(s) of financial assurance (e.g. construction security) to be secured by the Bank Sponsor.
	Any other restrictions on the proposed Bank Property.
Re	al Estate Records
	Preliminary Title Report completed within one year of submittal showing all easements and encumbrances (hyperlinked) on the proposed Bank Property. <sup>5</sup>
	A map (not to survey grade) that depicts all relevant property lines, easements, dedications, rights-of-ways, improvements, etc. on the proposed Bank Property.
	Explanation of all relevant recorded and unrecorded encumbrance (Although the Property Assessment and Warranty (PAW) is not required at this stage, use Attachment 3 of the PAW template.)
	If mineral rights are severed, a mineral remoteness opinion, prepared by a licensed geologist is required that includes the following information:

Page 9 May 05, 2021

<sup>&</sup>lt;sup>5</sup> Any liens and easements on the proposed Bank Property that may affect a Bank's viability will need to be resolved before a Bank can be approved.

	Introduction - Report purpose, location maps, legal description.
	Preliminary Title Report – Explanation of all relevant recorded and unrecorded encumbrance
	Description of surface and mineral estate ownerships, including all changes in ownership over the fifteen preceding years and rights to access the surface by the owners of the mineral estate.
	Specific mineral resources included and excluded in the mineral estate.
	Review of locatable, useable and salable mineral resources on the Bank Property.
	Maps and aerial photographs of property with delineated mineral estates.
	Assessment of mineral resource potential, including a map showing locations.
	Discussion of environmental constraints which may constrain mining.
	Opinion as to the likelihood of surface mining, or other forms of mining, including a determination whether the "probability of surface mining is so remote as to be negligible".
	References cited.
	Preparer's qualifications. Preparer's expertise shall include the ability to competently assemble, review and interpret title reports and provide legal descriptions of the ownership. All discussion of minerals, geology and mining potential shall be prepared by a California-Licensed Professional Geologist with demonstrated experience with mining and mineral experience. The report shall bear a California-Licensed Professional Geologist stamp and signature.
conserv the Stat Include allow us total acr	ral Protection – An affirmative statement that the Bank Property will be ed in perpetuity via a Conservation Easement or conveyance of fee title to e of California by Grant Deed to occur as part of the Bank establishment. In number of acres of the Bank Property excluding any easement areas that les incompatible with conservation. Provide a written description and the eage that contains easements that cover each of the proposed species by or other credit types.
the defir	Not Appropriate – An affirmative statement that the proposed Bank meets nition of "What Lands Are Appropriate for Banking?" (See <a href="www.wildlife.ca.gov/Conservation/Planning/Banking/Appropriate-Lands">www.wildlife.ca.gov/Conservation/Planning/Banking/Appropriate-Lands</a> ). proposed Bank Property been or is being used as:

Page 10 May 05, 2021

<sup>&</sup>lt;sup>6</sup>Pursuant to California Civil Code Section 815 and Government Code Section 65967, only certain entities may be approved to hold an interest in mitigation lands.

Ш	☐ CDFvv owned or conserved lands.		
	Land used as mitigation for a previous project(s).		
	Land already designated or dedicated for park or open space use, where that use is generally compatible with sustaining biological values.		
	Land purchased for designated purposes which are not consistent with habitat preservation, where the use of the land is irrevocably limited to the incompatible activity (e.g., lands purchased for roads, landfills, etc.).		
	Land acquired by a public entity (e.g., with State Bond Act funds) or provided to a jurisdiction for park or natural open space purposes. These criteria excludes land purchased by state and local agencies specifically for the purposes of mitigation or mitigation banking assuming the funding source is appropriate.		
	Lands with existing easements that are incompatible with the purposes of the Bank.		
	Details regarding public funding received for restoration, acquisition or other purposes on all or a portion of the proposed Bank Property (e.g., funding source, amount received, purpose, number of acres affected by each purpose, etc.).		
	ase I Environmental Site Assessment: Provide a current (not dated more than onths prior to the submittal date) Phase I Environmental Site Assessment.		
	<b>mits</b> – A list of federal, state, and local permits/authorizations/approvals required construction and operation of the Bank.		

Page 11 May 05, 2021

# Draft Bank Enabling Instrument Checklist for Conservation and Mitigation Banks in California [Revised May 2021]

Please refer to the "Interagency Guidance for Preparing Mitigation Bank Proposals in California", revised May 2021, for information and instructions related to the submission requirements for a conservation and mitigation bank proposal.

The following are the submission requirements for a Draft Bank Enabling Instrument (BEI). The BEI package should include documents/information provided from the Prospectus Checklist. Provide the following information and a copy of this checklist with the submittal of a Draft BEI. Any proposed modifications to the BEI template shall be identified using tracked changes and explained in a memorandum.

For submittal of documents, please contact the agencies reviewing the bank proposal for instructions how to appropriately submit a package.

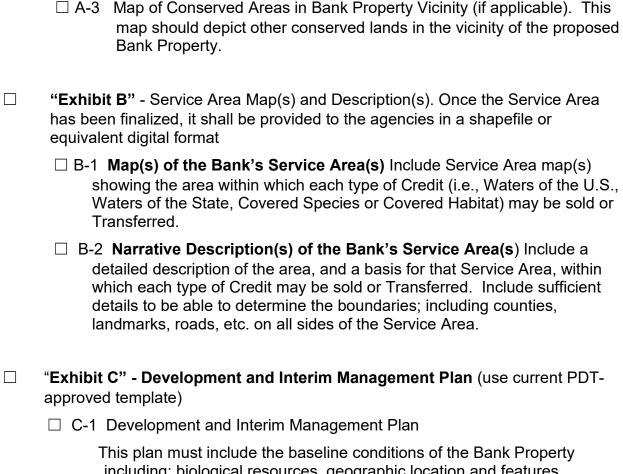
At a minimum, an electronic copy of this checklist and associated documents must be uploaded to the Cyber Repository in RIBITS, <a href="https://ribits.ops.usace.army.mil">https://ribits.ops.usace.army.mil</a>. The complete package consists of individual PDFs of the instrument and exhibits, an editable format of the BEI, the draft Conservation Easement or Grant Deed (if fee title to the State of California), and other applicable template-derived documents with track changes. The Draft BEI should include the most recent banking templates and the other necessary exhibits listed below.

If revised documents are submitted, you must provide a clean copy, a redline/track changes copy, and a summary of major changes with justification for such changes, along with the current revision date. In addition, the document must be uploaded to the proposed Bank's Cyber Repository in RIBITS.

#### **CHECKLIST**

fications i	The most current PDT-approved template must be used and any proposed must be documented using tracked changes. All major changes from the be justified in writing.
"Exhib	it A" - Bank Location Maps (shapefile or equivalent digital format)
□ A-1	General Vicinity Map: This map should show the Bank location in relation to cities, towns, or major roads, and other distinguishable landmarks with sufficient detail to allow the Bank Property to be easily located.
□ A-2	Map of Property including Bank Property. This map should illustrate Property and Bank Property boundaries, Construction Phases, and any planned Subsequent Phases on a topographic map, being established on CA state plane coordinates.

Page 1 May 05, 2021



including: biological resources, geographic location and features, topography, hydrology, vegetation, past present and adjacent land uses, an Aquatic Resource Delineation (if applicable), and a list of species and habitats occurring on the Bank Property. Include a description of the objectives of the Mitigation Bank and activities and methodologies for establishing, restoring, and/or enhancing Waters of the U.S. and/or Waters of the State or other habitat types. Detail anticipated increases in functions and services of existing aquatic resources and their corresponding effect within the watershed (i.e. habitat diversity and connectivity, floodplain management, or other landscape scale functions). Include map(s) of the overall mitigation bank design, a description of habitat establishment goals, objectives and Performance Standards, a discussion of ecological suitability of the site to achieve the stated goals and objectives (i.e. watershed/hydrology analysis, soils, topography, compatibility with adjacent land uses, watershed management plans, critical habitat designation, NCCP, HCP, and species recovery plans). Include maps detailing the anticipated location, acreages, and types of proposed Credits. Include historic aerial photographs and/or historic topographic maps (if available). If restoration is proposed; monitoring methodologies required to evaluate and meet the Performance Standards; an approved schedule for reporting monitoring results; a

Page 2 May 05, 2021

discussion of possible Remedial Actions; surrounding land uses and zoning along with the anticipated future development in the area; and any other information deemed necessary by the [Choose one: IRT or Signatory Agencies]. The Development Plan must clearly specify how each Construction Phase will be constructed and monitored in sufficient detail that a third-party acting on the Construction Security could complete establishment of any given phase.

The Development Plan must include a detailed description of Interim Management activities, including the short-term management, monitoring, Adaptive Management, reporting and other activities to be implemented by the Bank Sponsor during the Interim Management Period. Interim Management activities must be described for managing each Construction Phase independently as well as together. If no development actions are proposed for a preservation only bank, then this Exhibit might only include interim management activities and Exhibit C-2 may not apply.

#### ☐ C-2 Construction Security Analysis and Schedule

Provide a copy of the third-party estimate or contract that is being relied upon to determine the proposed amount of the Construction Security Construction Phase. Include a specific Construction Security Analysis and Schedule for each Construction Phase.

### ☐ C-3 Performance Security Analysis and Schedule

Specify the amount of the Performance Security based upon the amount of Construction Security in **Exhibit C-2**. Include a specific Performance Security Analysis and Schedule for each Construction Phase.

### ☐ C-4 Interim Management Security Analysis and Schedule

This analysis and schedule shall consist of a table and/or spreadsheet that identifies all tasks (management, monitoring, reporting); task descriptions; labor (hours); cost per unit; total cost, frequency, timing or scheduling of the tasks; the total annual funding necessary for each task; and any associated assumptions for each task required for Interim Management. The total annual expenses should include administration and contingency costs. This analysis must be included for each Construction Phase.

Cost estimates should be based on tasks implemented by a third-party in present day dollars or equipment prices in present day dollars

Page 3 May 05, 2021

"Exhibit D" - Bank Management and Operation Documents
☐ D-1 Endowment Fund Analysis, Cost Justifications and Funding Schedule
This analysis and schedule shall consist of a table and/or spreadsheet that shows the projected annual capitalization rate, all of the tasks (management, monitoring, reporting); task descriptions; labor (hours); cost per unit; cost, frequency, timing or scheduling of the tasks; the total annual funding necessary for each task; and any associated assumptions for each task required by the Long-term Management Plan. The total annual expenses should also include administration and contingency expenses. The Endowment Fund Analysis and Schedule is developed assuming that each Construction Phase is constructed and managed by itself without the economies of scale or other cost reductions that may occur if all Construction Phases are implemented.
Cost estimates should be based on tasks implemented by a third-party in present day dollars or equipment prices in present day dollars.
This Endowment Fund Analysis and Schedule in this Exhibit D-1 is specific to funding long-term management of the Bank Property by the Property Owner. The endowment funding required by the Grantee to hold and monitor the Conservation Easement must be addressed by the Bank Sponsor in a separate and distinct Endowment Agreement to be included as part of Exhibit E. Such separate Endowment Agreement is not considered part of Exhibit D-1.
☐ D-2 Agreements, Instructions and Forms for Submission or Disbursement of Endowment Funds, as applicable:
a. Endowment Agreement
b. Deposit Document
c. Deposit Procedures
d. Annual Funding Report Templates
□ D-3 Long-Term Management Plan
The Long-term Management Plan identifies the perpetual management, monitoring, and reporting activities to be conducted after the Interim Management Period. The most current PDT-approved template must be used and any proposed modifications must be documented using tracked

Page 4 May 05, 2021

Management Plan;

changes. All major changes from the template must be justified in writing.

1. Purpose of Bank establishment and purpose of Long-term

- 2. A description of the setting, location, history and types of land use activities, geology, soils, climate, hydrology, habitats present (once Bank meets Performance Standards) and species descriptions;
- 3. Overall management, maintenance and monitoring goals, objectives and specific tasks; timing of implementation; and a discussion of any constraints which may affect goals;
- 4. The Endowment Fund Analysis and Schedule (**Exhibit D-1**);
- Discussion of Adaptive Management actions for reasonably foreseeable events and thresholds for evaluating and implementing Adaptive Management (e.g., response to impacts caused by unauthorized access to the site or wildfire);
- 6. Monitoring and Reporting requirements and schedule;
- 7. Rights of access to the Bank Property and prohibited uses of the Bank Property as provided in the [Choose one: Conservation Easement or Grant Deed]; and
- 8. Procedures for amendments and notices.
- 9. Include a reference to the Historic Properties Treatment Plan (**Exhibit J-3**), if applicable.

"Exhibit E" - Real Estate Records and Assurances
☐ E-1 Property Assessment and Warranty
<ul> <li>Property Assessment and Warranty prepared in accordance with the approved template.</li> </ul>
☐ Preliminary Title Report (current) for the Bank Property
☐Encumbrance Documents
☐Summary and Explanation of Encumbrances
☐Maps listed in Property Assessment and Warranty template
□Draft Subordination Agreement
☐ E-2 Real Estate Instrument
The form of the Conservation Easement using the approved template, including all exhibits to the Conservation Easement [or, if fee title to the State, substitute: The form of the Grant Deed, including all exhibits to the Grant Deed]. Any proposed modifications to the Conservation Easement

Page 5 May 05, 2021

template must be documented using tracked changes. All major changes from the template must be justified in writing. ☐ E-3 Mineral Remoteness Report If mineral rights are severed, a mineral remoteness opinion, prepared by a licensed geologist is required that includes the following information: Introduction - Report purpose, location maps, legal description. Preliminary Title Report – Explanation of all relevant recorded and unrecorded encumbrance П Description of surface and mineral estate ownerships, including all changes in ownership over the fifteen preceding years and rights to access the surface by the owners of the mineral estate. Specific mineral resources included and excluded in the mineral П estate. П Review of locatable, useable and salable mineral resources on the Bank Property. П Maps and aerial photographs of property with delineated mineral estates. П Assessment of mineral resource potential, including a map showing locations П Discussion of environmental constraints which may constrain mining. Opinion as to the likelihood of surface mining, or other forms of mining, including a determination whether the "probability of surface mining is so remote as to be negligible". References cited. П Preparer's qualifications. Preparer's expertise shall include the ability to competently assemble, review and interpret title reports and provide legal descriptions of the ownership. All discussion of minerals, geology and mining potential shall be prepared by a California-Licensed Professional Geologist with demonstrated experience with mining and mineral experience. The report shall bear a California-Licensed Professional Geologist stamp and signature. "Exhibit F" - Bank Crediting and Credit Transfers ☐ F-1 Credit Evaluation and Credit Table A "Credit Evaluation" is an explanation of the evaluation undertaken to formulate the value of each type of Credit and the total number of each

Page 6 May 05, 2021

type of Credit. The "Credit Table" should show the number and type of Credits Released as mitigation or compensation for agency-approved projects and other impacts in the Service Area(s). The table should distinguish between the following categories of Credits: Waters of the U.S.;

http://www.spd.usace.army.mil/Portals/13/docs/regulatory/mitigation/Mit Mon.pdfState; Covered Species and Covered Habitat Preservation; Covered Species and Covered Habitat Establishment.

☐ F-2 Credit Sales and Transfer Agreements and Payment Receipt Templates
☐ F-2a: Credit Sales Agreement
☐ F-2b: Caltrans Standard (STD) 213/Credit Sales Agreement
☐ F-2c: Combined Credit Sales and Transfer Agreement
☐ F-2d: Caltrans Combined Credit Sales and Transfer Agreement
☐ F-2e: Credit Transfer Agreement
☐ F-2f: Caltrans STD 213/Credit Transfer Agreement
☐ F-3 Credit Transfer Ledger Template
Credit Transfer Ledger shall include, at a minimum:
a. Bank name;
b. Total number of each type of Bank Credit;
c. Credit purchaser name, address and phone number;
d. Project name;
e. Project applicant name, address, and phone number;
f. Agency project file numbers;
g. Date of Credit Transfer;
<ul><li>h. Type(s) of Credit(s) sold and/or Transferred;</li></ul>
<ol> <li>Number of Credits sold and/or Transferred;</li> </ol>
<ol><li>j. Number of Credits applied; and Transferred;</li></ol>
k. Balance of each type of Credit remaining, and;
<ol> <li>A declaration that the Bank Sponsor has entered the Transfer into RIBITS.</li> </ol>
☐ F-4 Instructions for Species Credit Transfers Using RIBITS <i>[if applicable</i> ]
☐ F-5 Credit Release Schedule and Funding Schedule for Covered Species and Covered Habitats
☐ F-6 Implementation Fee Schedule (if applicable)

Page 7 May 05, 2021

<b>"Exhibit G"</b> - Phase I Environmental Site Assessment (not dated more than 6 months prior to the date the bank agreement package is submitted to the agencies).
"Exhibit H" - Biological Resources Survey
Biological Resources Survey(ies) of the Bank Property shall be recent (less than 5 years old) and describe the biotic and abiotic baseline of the Bank Property and should include descriptions of the following with maps: a) the Bank Property's geographic location and features, including topography, hydrology, soils, and vegetation; b) current functions and services of aquatic resources; c) inventory of all biological resources, including: description of vegetation communities and a complete plant species list, presence of Federally-threatened or endangered species, and/or their habitats, as determined by protocol surveys or other appropriate survey methodology, state-listed threatened and endangered species and other species of special concern, other wildlife species that may be present, and presence of non-native species on the Bank Property; and d) past and present land uses, including grazing practices.
"Exhibit I" – Aquatic Resource Delineation (if applicable)
Bank Sponsor shall provide a copy of the aquatic resource delineation and any jurisdictional determination issued by USACE and/or Regional Water Board for the Bank Property.
<b>"Exhibit J</b> " - Cultural, Historical, Archeological, and Native American Resources ("Cultural Resources") – For banks that do not propose species/habitat credits under the authority of CDFW this information must be provided under a separate cover. This exhibit will then be referenced as a placeholder.
Cultural Resources requirements met for all Construction Phases. Information regarding the character, location, and ownership of historic properties shall not be included within this exhibit or uploaded to RIBITS, pursuant to Section 304 of the National Historic Preservation Act (NHPA) and 36 CFR 800.11c.
☐ J-1 Identification, Inventory and Evaluation
Cultural resources inventory and evaluation shall include the following: a) a description and map of the area of potential effects ("APE") or permit area if USACE-only Bank, b) a description of each cultural resource and a brief statement identifying the specific location of each cultural resource within the APE/permit area, c) a description of how the boundary was determined for each cultural resource identified, and d) a determination of eligibility for the National Register of Historic Places (National Register),

Page 8 May 05, 2021

as determined by the lead Federal agency in consultation with the State Historic Preservation Officer (SHPO), and e) where appropriate, eligibility recommendation for listing on the California Register of Historical Resources. Cultural resources that are recommended eligible for listing in the National Register are called "historic properties" under the Federal regulations and "historical resources" under the California regulations.

☐ J-2 Compliance Documentation [if applicable]

If the lead Federal Agency has made a previous determination that the proposed Bank would have no potential to cause effects or would result in no adverse effect to cultural resources, the Bank Sponsor shall include the previous determination under a separate cover. However, if it is determined that the undertaking will have an adverse effect on a historic property, the lead Federal Agency will need to execute a Memorandum of Agreement (Section 106 agreement) with SHPO, and the Advisory Council on Historic Preservation if they have entered the consultation, as documentation of compliance with Section 106 of the National Historic Preservation Act of 1966, as amended. If the undertaking may cause a substantial adverse change in the significance of a historical resource then, pursuant to California Code of Regulations, Title 14, § 15064.5(b), preparation of an environmental impact report is required.

☐ J-3 Historic Properties Treatment Plan [if applicable]

A historic property treatment plan (HPTP), approved by the lead Federal Agency and the SHPO, shall be prepared prior to any ground-disturbing activities conducted on the Bank Property. The HPTP will be included in the Section 106 agreement as an appendix. Ground disturbing activities must be conducted in accordance with the stipulations of the Section 106 agreement (**Exhibit J-2**). The plan shall include both short and long-term management of the historic properties. In addition, each applicable Federal Agency will make compliance with the Section 106 Agreement a condition of any Federal authorization or approval.

"Exhibit K" - Other Documentation, Permits, Permit Amendments or Revisions

To the extent not already obtained, the Bank Sponsor or Property Owner will be responsible for obtaining all appropriate environmental documentation, permits, permit amendments, or other authorizations needed to establish and maintain the Bank, including but not limited to the list below. Enclose the required documentation for all Construction Phases.

Include only those that apply and add others as necessary:

- a. Department of the Army Permits/approvals (e.g. Clean Water Act permit and/or 408 Permission);
- Environmental documents, findings and notices prepared or filed by Lead Agency to comply with CEQA and NEPA;

Page 9 May 05, 2021

- c. Water Quality Certification or Waiver under § 401 of the Clean Water Act;
- d. General or Individual Waste Discharge Requirements Under the Porter–Cologne Water Quality Control Act, Water Code § 13000 *et seq.*;
- e. Streambed Alteration Agreement (Fish and Game Code § 1600 et seq.);
- f. Federal Endangered Species Act compliance (16 U.S.C. § 1535 et seq.) (ESA) (§ 7 or § 10);
- g. California Endangered Species Act compliance (Fish and Game Code § 2050 et seg.);
- h. Magnuson-Stevens Fishery Conservation and Management Act compliance (16 U.S.C. § 1801, et seq.);
- i. Flood Protection Board Permit for streams listed in Table 8.1 in title 23 of the California Code of Regulations; and,
- j. County/City Grading Permit(s) or other local approvals

Page 10 May 05, 2021